Memorandum

To: Sean Scanlon, Tweed Airport Date: February 21, 2020

From: Laurel Stegina, FHI

Subject: Tweed Master Plan Update Community Advisory Committee Meeting #1

Summary of 2/13/2020 Meeting

The first Community Advisory Committee (CAC) meeting for the Tweed-New Haven Airport (HVN) Master Plan Update was conducted from 6pm to 8pm in the Airport Administration Building conference room. Sean Scanlon welcomed CAC members, the consultant team conducted a presentation, followed-up by questions and discussion with CAC members.

The CAC Meeting was attended by 11 CAC members of the community along with several members of the project team and Tweed Airport staff.

Jeff Wood of McFarland Johnson (MJ), the project manager for the Master Plan Update, explained what an airport Master Plan is, the need for the Master Plan, the Master Planning process, the project schedule, and key issues and goals. He explained the public outreach plan for the project. He explained the role of the CAC, which is to act as a vehicle for communications about the Master Plan to constituents, provide feedback on project team work, and act as a "sounding board" for development and analysis of alternatives later in the process. There will be four CAC meetings held at key milestones of the Master Plan process.



Laura Canham of MJ presented on the airport inventory of existing facilities, including runways, taxiways, aprons, hangars, terminal building and support facilities. Laurel Stegina of Fitzgerald & Halliday, Inc. (FHI), presented on existing environmental resources on and adjacent to the airport property, including historic, Section 6(f), coastal resources, wetlands, floodplains, and federal and state threatened and endangered species. Rick Lucas of MJ presented on forecast information and the design aircraft for both general aviation and commercial aircraft, including the service area, trends, and operations.

Next steps in the Master Plan process include discussion of the forecast with the Federal Aviation Administration (FAA) and FAA approval, review of facility requirements by the project team, development of alternatives, followed by preparation of the Airport Layout Plan (ALP) for FAA review and approval. CAC meetings will be held at each of these key milestones.

After the presentation was completed, the attendees were asked if there were questions or comments. The following is a summary of the issues raised by CAC members and key discussion points.

- CAC member requested that Uber/Lyft vehicles refrain from parking in front of residents. Sean Scanlon is meeting with these businesses and will share this concern.
- In response to a CAC member inquiry, the project team noted that newer aircraft will continue to be quieter than their older counterparts.

- The focus of this master plan is on the local service area and capturing the immediate local market, which is located south and west of the airport (coastal Connecticut) and from the east. The biggest market capture would be from people who are currently using New York City airports.
- A goal is for HVN to better serve the business community through marketing its services and working closely with neighbors and town officials.
- It was noted that there is no magic number of enplanements that translate into profitability for HVN, but higher enplanements can be expected to bring economic benefit to the surrounding communities, by providing more direct access for key regional employers and those doing business with them. The airport benefits, for example, when planes fuel-up at or when other services are purchased at HVN.
- In response to question about who decides where commercial airlines fly to and from, it was noted
 that the commercial airlines make this decision themselves based on the market. Facilities at HVN
 limit the types of opportunities that are available however it is believed that the market can
 support some additional air service above existing levels. Multiple commercial airlines at HVN
 would create new opportunities by providing additional flights and connections at other airports.
- The methodology for determining forecast for enplanements was discussed, and the project team provided details on the assumptions and data used.
- In response to an inquiry about what will be presented at the next public meeting, the project team noted that much of the information presented at the first CAC meeting will be shared at the next public meeting, planned for June 2020. Alternatives are anticipated to be shared with the public in December 2020.
- In response to an inquiry about how long it is likely to take to build the projects proposed by the
 Master Plan, the project team noted that it could take 5-10 years or more. After the Master Plan
 process is completed and the ALP approved by FAA, projects that advance will be subject to
 National Environmental Policy Act (NEPA) and environmental permitting processes. This assumes
 availability of federal and/or state funding.
- It was noted that the aviation industry changed almost immediately after the last Master Plan was approved due to the terrorist attack of September 11, 2001.
- Airlines are competing, globally, for the cutting edge in technology and aircraft. Electric aircraft
 will be available in the not-too-distant future for short hops and flight training. Long-distance flying
 is not feasible at this time due to battery energy density (weight).

Attendees:

- Sean Scanlon, HVN
- Jeremy Nielson, HVN/Avports
- Felipe Suriel, HVN/Avports
- Eugene Harris, New Haven Resident
- Scott Luzzi, Yale
- David White, West Haven Resident and Board of Directors
- Chuck Licata, East Haven Assistant Fire Chief
- Joe Deko, East Haven Councilman
- Bob Cubellotti, Former East Haven Town Councilman
- Arlene Depino, New Haven Resident
- Katha Cox
- Susan Godshall, New Haven Resident
- Kevin Rocco, Biorez Inc.

- Pete Leonardi, East Haven Resident and Board of Directors
- Laurel Stegina, FHI
- Jeff Wood, McFarland Johnson
- Rick Lucas, McFarland Johnson
- Laura Canham, McFarland Johnson



MASTER PLAN UPDATE

Tweed-New Haven Airport Authority



Agenda

- Introductions
- Master Plan Process
- What is the Master Plan?
- Schedule
- Public Outreach
- Role of Advisory Committees
- Key Issues and Goals
- Inventory

- Environmental Overview
- Draft Forecast (as presented to FAA)
- Design Aircraft
- Next Steps

Introductions

- Sean Scanlon, Executive Director
- Jeremy Nielson, Airport Manager
- Consulting Team:
 - McFarland Johnson
 - Fitzgerald Halliday, Inc.
 - ASM Americas
 - Harris Miller Miller & Hanson, Inc.
 - Woolpert
- TAC Members



Master Plan Process



Public Outreach



What is the Master Plan?

- The official planning document for the airport
- Last completed in 2002 (18 years ago)
- A comprehensive study for short-, medium-, and longterm development
- Graphically shows the Airport's long-term development plan
- Justifies and validates proposed development
- Establishes an implementation plan
- Prepared per FAA AC 150/5070-6B, Airport Master Plans



Schedule

	Sept 2019	Oct 2019	Nov 2019	Dec 2019	Jan 2020	Feb 2020	Mar 2020	Apr 2020	May 2020	Jun 2020	Jul 2020	Aug 2020	Sep 2020	Oct 2020	Nov 2020	Dec 2020	Jan 2021	Feb 2021	Mar 2021
Airport Mapping and Survey											\rightarrow								
Inventory				+															
Environmental Overview				\rightarrow															
Forecasts of Aviation Demand						\rightarrow													
Facility Requirements									\rightarrow										
Alternatives Analysis												\rightarrow							
Financial & Implementation Plan														>					
Deliverables							*			*					+				+
Public Meetings				+						+						+			
Technical Advisory Committee & Community Advisory Committee Meetings					>					+		+				+			



Public Outreach

- Four (4) public meetings
 - Two (2) listening sessions
 - New Haven
 - East Haven
 - Two (2) community informational workshops
- Project Website
- Social Media Support
- Project Newsletter
- Public Participation Plan
 - Outreach milestones
 - Methods of communicating with the public



http://mediaschool.ohio.edu/using-social-media-for-social-support



Committee Roles

- Community Advisory Committee (CAC)
 - Act as vehicle for communications about study to stakeholder constituents
 - Provide feedback on project team work
 - Act as 'sounding board' for development and analysis of various alternatives
 - Four (4) meetings

Committee Roles

- Technical Advisory Committee (TAC)
 - Assist project team with technical expertise
 - Provide oversight and technical review of work
 - Act as 'sounding board' for development and analysis of various alternatives
 - Assist in distribution of information to constituent organizations/agencies
 - Four (4) meetings



Key Issues and Goals



- Identify Runway 2-20 ultimate length (1)
- Determine terminal area improvements to meet demand (2)
- Future of Runway 14-32 (3)
- Identify opportunities for economic sustainability
- Determine phasing and implementation plan for recommended improvements
- Engage the public throughout the process
- Maintain planning flexibility for future aviation industry changes

McFarland Johnson

Inventory

Inventory

Forecasts

Environmental Overview

Facility Requirements

Alternatives

Airport Layout Plan (ALP)

- Goal: Identify Existing Facilities and Conditions
 - Runways
 - Taxiways
 - Aprons
 - Hangars
 - Terminal Building
 - Support Facilities

Airside Facilities

Taxiways:

- Partial Parallel: Taxiways A & B
- Full Parallel: Taxiway C
- Stub: Taxiways E, H, & J
- Connecting: Taxiways D, F, & G

Rwy 2-20

Runway 2-20:

- Primary Runway
- 5,600' by 150'
- HIRL
- Visual Approach Aids
 - 4-Box PAPI & MALSF (Runway 2)
 - 4-Box VASI (Runway 20)
- Instrument Approach Aids
 - ILS, GPS (Runway 2)
 - GPS (Runway 20)

Runway 14-32:

- Closed Crosswind Runway
- 3,626' by 100'
- MIRL
- 4-Box PAPI (Runway 32)



Landside Activities



GA / East Ramp:

- Services 3 Corporate Hangars
- 42,000 SY
- 43 Marked Tie Downs
- Fuel Farm Adjacent to Ramp
- Provides Access to T-Hangars via Taxilane



Terminal / West Ramp

- Services Terminal Building
- Deicing Pad
- 25,000 Square Yards (SY)



Landside Activities – Hangars

Conventional Hangars:



- Hangar 1 Aircraft Storage
- Hangar 2 Aircraft
 Maintenance





Hangar 3 – Aircraft Storage

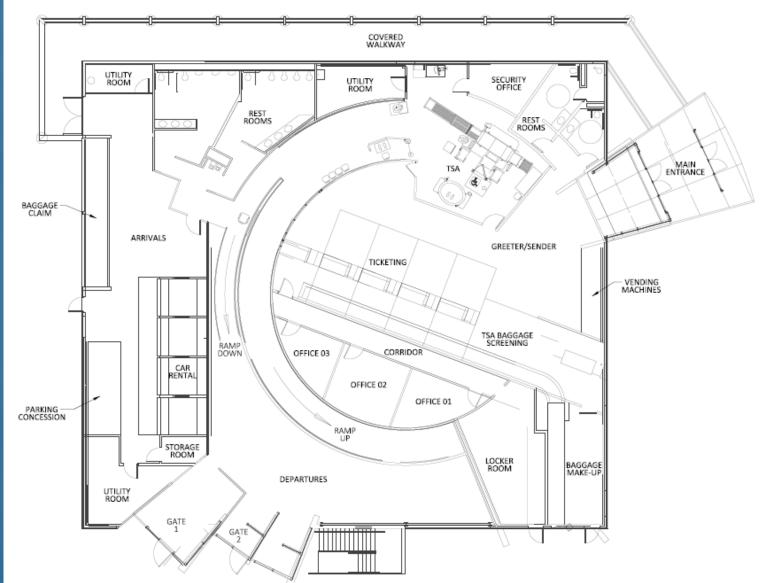
T-Hangars

- Two Structures
 - 16 Units
 - 4 Units
- Through-The-Fence
 Agreements with FAA





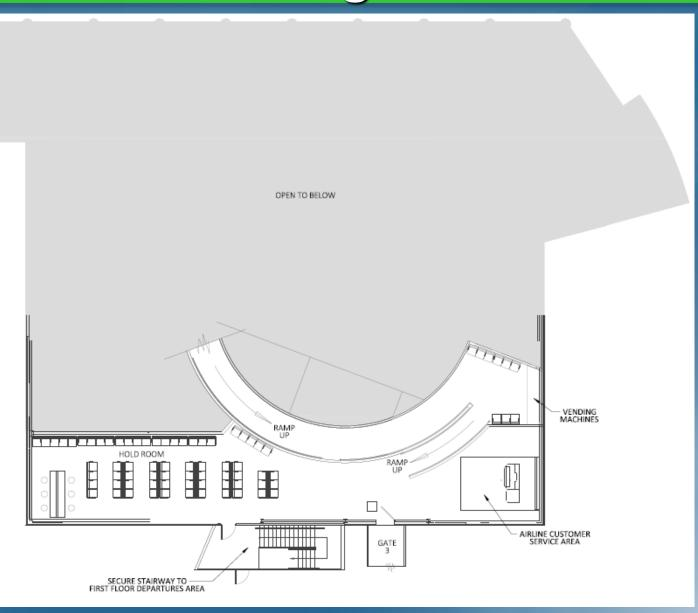
Terminal Building – First Floor



Key Areas:

- TSA Space Constraints
- Passenger
 Flow at
 Ticketing
 Counter
 - Curbside
 Traffic

Terminal Building – Second Floor



Key Area: Passenger Flow Near Gate 3

Environmental

Inventory

Forecasts

Environmental Overview

Facility Requirements

Alternatives

Airport Layout Plan (ALP)

Goal: early identification of constraints to minimize environmental impacts



Environmental Topics Studied

- Land Use
- Zoning
- Historic/Cultural
- Section 6(f) Resources
- Farmlands
- Threatened & EndangeredSpecies
- Coastal Resources
- Floodplains
- Wetlands

- Water Quality
- Hazardous Materials & Solid Waste
- Energy Consumption
- Socioeconomics
- Environmental Justice
- Visual Effects
- Air Quality



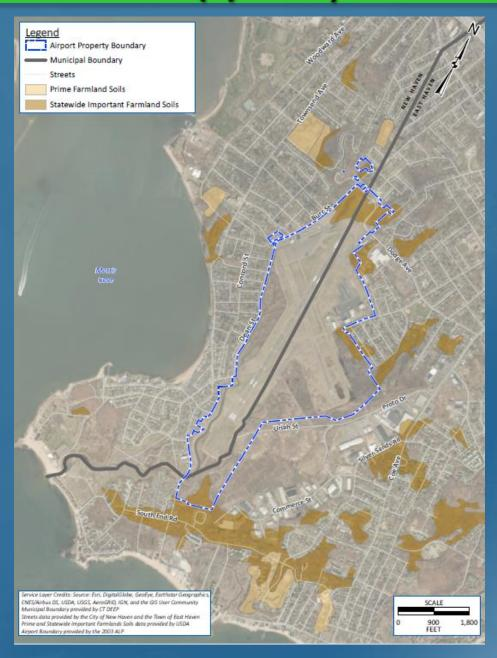
Historic Resources, Section 4(f)



- National Register Historic Places Properties
 - Five Mile Point Lighthouse
 - Lighthouse Point Carousel
 - Fort Nathan Hale
 - Morris Cove District
 - Morris House
 - Raynham Estate



Section 6(f) Properties



- U.S. Land & Water Conservation Fund Act Properties
 - East Shore Park
 - Lighthouse Park

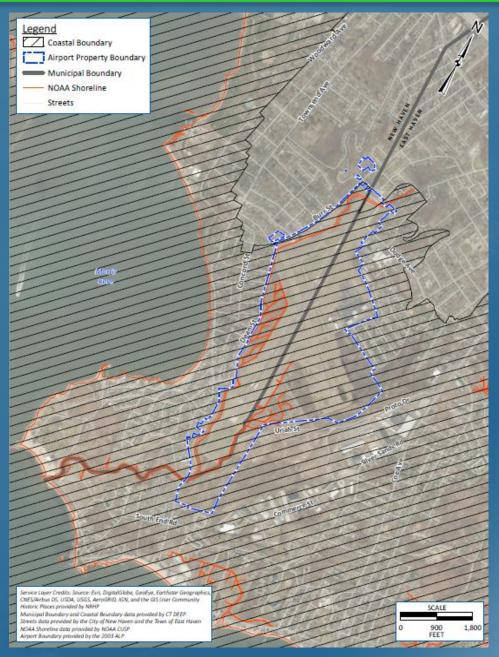
Floodplains



- Federal Emergency
 Management Agency
- Zone AE
 - 100-year flood plain
 - Entire airport
 property, except
 northwestern most
 corner

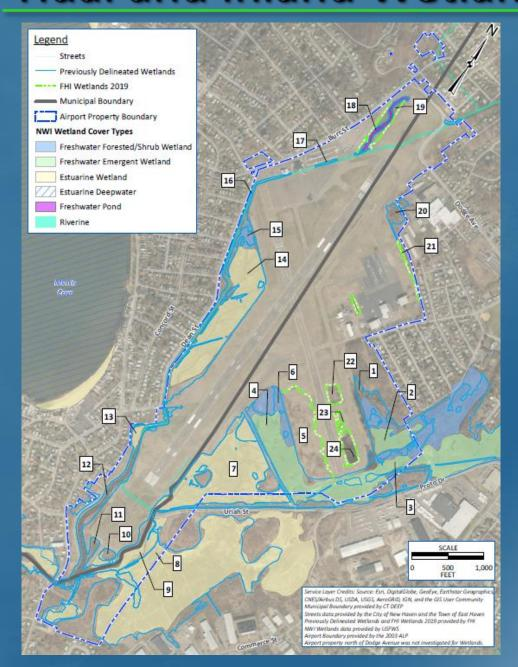


Coastal Resources



- Connecticut Coastal
 Management Act
 - CT Coastal Boundary
 - Coastal Flood HazardArea
 - Shoreland
 - Tidal Wetlands
 - Inland Wetlands

Tidal and Inland Wetlands



- Field verified 24 wetland areas
 - 13 inland
 - 8 tidal
 - 3 riverine/ponded

Threatened & Endangered Species



- Connecticut
 Department of
 Energy &
 Environmental
 Protection Natural
 Diversity Database
 - Grassland Bird
 - Shorebirds
 - Turtle/AquaticSpecies

Forecasts

Inventory

Forecasts

Environmental Overview

Facility Requirements

Alternatives

Airport Layout Plan (ALP)

- Goal: Devise a Realistic Forecast
 - General Aviation (GA)
 - Service Area
 - Trends
 - Historic and Forecast Operations
 - Historic and Forecast Based Aircraft
 - Commercial Aviation
 - Catchment Area
 - Trends
 - Historic and Forecast Enplanements
 - Historic and Forecast Operations
 - Existing and Future Design Aircraft



General Aviation Service Area





General Aviation Trends









- Growth in Jet and Turbo Prop Aircraft
- Decline in Single and Multi-Engine Piston Aircraft
- Increase in Business GA Activity
- Decrease in Recreational GA Activity
- Increase in Fuel Prices
- Fractional
 Ownership



General Aviation Operations

Historical GA Operations

Methodology:

FAA National Aerospace Forecast

Historical Trends
Not Indicative of
Future
Performance,
2008-2010
Recession Key
Contributor for
Decline



GA Operations Forecast By Type

	Itinerant GA	Local GA	Total GA Operations
2020	10,145	9,468	19,612
2025	10,298	9,610	19,908
2030	10,453	9,755	20,209
2035	10,611	9,903	20,513
2040	10,771	10,052	20,823



Based Aircraft

Methodology: FAA
National Aerospace
Forecast for
General Aviation
Fleet

Single Engine
Piston Aircraft:
Decline in
Traditional Single
Engine, Offset by
Growth in
Light/Sport Aircraft

Multi/Turbo,
Stable, Strongest
Growth in Jet
Aircraft

Historical Based Aircraft

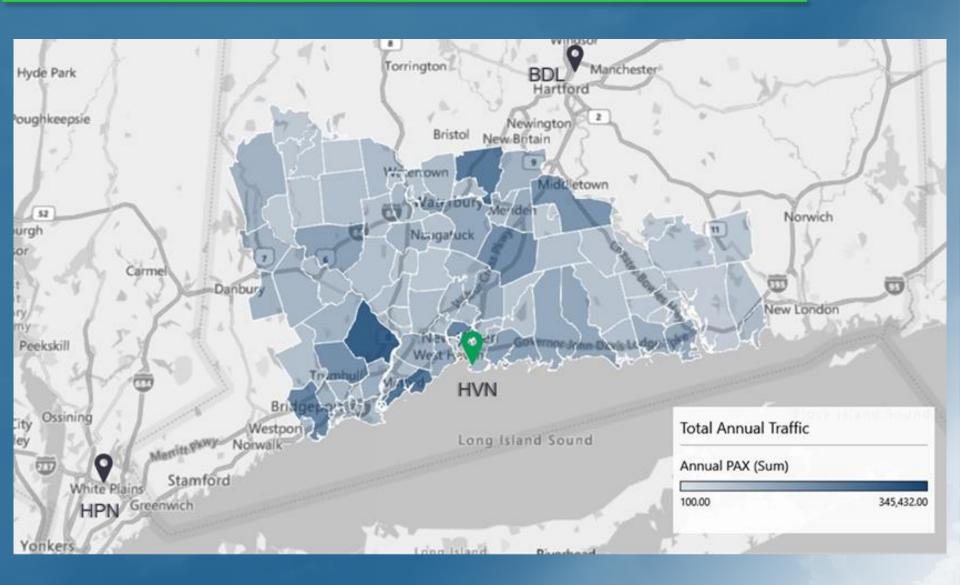


Based Aircraft Forecast By Type

Year	Single	Multi	Turboprop	Jet	Total
2019	42	3	2	3	50
2025	42	3	2	3	50
2030	44	3	2	4	53
2040	45	3	3	5	56



Commercial Service Area





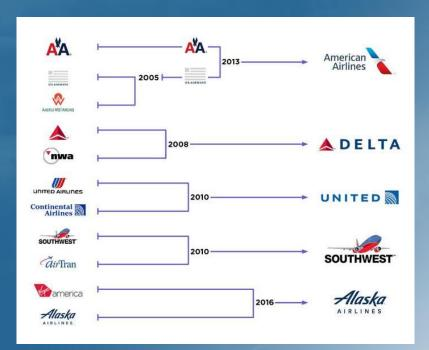
Commercial Service Trends



- NITE!
- American Eagle ...



- Reduction/Removal of Turboprop Aircraft
- Up-Gauging to Larger Aircraft
- Decreasing Frequency
- Increased Congestion at Hub Airports
- ULCC and LCC Presence at Smaller Airports
- Causes: Pilot Supply, Fuel Prices, Competition, Airport Capacity and Costs (Hubs)



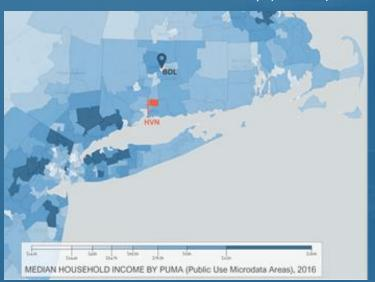


Socioeconomic Highlights

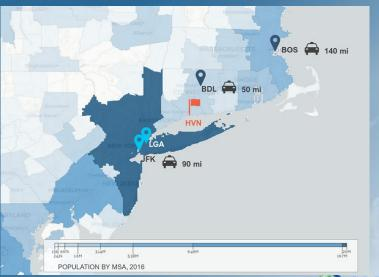
- Strong Socioeconomic Characteristics Favor Enplanement Growth
- 2nd Largest Bioscience Cluster in New England
- Yale Employs 14,000 People and Undergoing \$1 Billion Expansion



Median Household Income, \$14k-\$156k

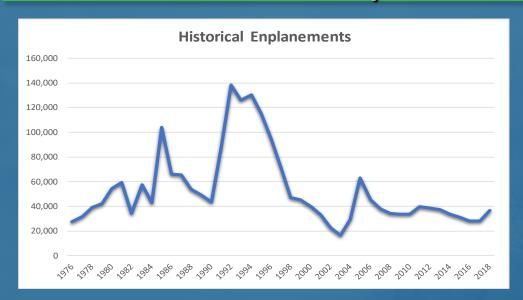


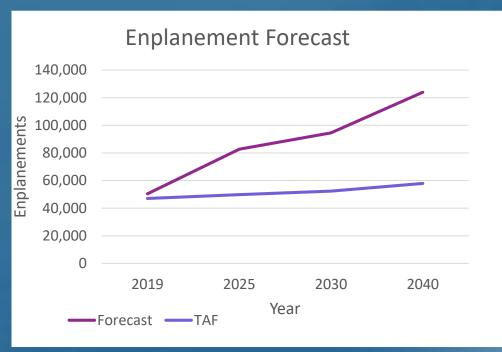
Population by MSA, 13k-20M





Commercial Enplanements





- Consolidation and Profits Have Stabilized Airline Industry
- New Aircraft and Service Models Create Opportunity for HVN
- Socioeconomic Profile Highlights Opportunity

Year	Forecast	TAF	% Difference
2019	50,355	46,953	7.2%
2025	82,723	49,836	66.0%
2030	94,531	52,380	80.5%
2040	123,999	57,861	114.3%



Forecast Overview/TAF Comparison

	Baseline	Forecasts			
	2019	2025	2030	2040	CAGR
FAA TAF (2019)					
Enplanements	46,953	49,836	52,380	57,861	1.05%
Total Operations	26,255	26,162	26,394	26,895	0.12%
Based Aircraft	59	65	70	80	1.53%
Master Plan Forecast					
Enplanements	50,355	82,723	94,531	123,999	3.40%
Total Operations	25,219	25,923	26,476	27,631	0.46%
Based Aircraft	50	51	53	56	0.57%
Percent Difference From TAF					
Enplanements	7.2%	66.0%	80.5%	114.3%	
Total Operations	-3.95%	-0.91%	0.31%	2.74%	
Based Aircraft	-15.25%	-21.54%	-24.29%	-30.00%	



Existing/Future Design Aircraft

Existing - Embraer 175



Future - Airbus 319/320



Existing - Gulfstream V/550



AAC/ADG	III	Total
С	1,036	2,777
D	166	429
Total	1,224	



Next Steps

- Forecasts FAA Approval
- Facility Requirements
- Alternatives
- Airport Layout Plan FAA Approval

After the Master Plan

- National Environmental Policy Act (NEPA) process
- Final Design and Permitting
- Begin Implementation



Conclusion / Questions



